

Town Common Event Center & Restaurant Project

- 2010 Town Common Master Plan
- 2016 Updated Town Common Master Plan
- Project Envisioned by the City
- Proposed Location
- Council Goals & Priorities
- Summary



Find yourself in good company®

TOWN COMMON EVENT CENTER & RESTAURANT PROJECT 2010 TOWN COMMON MASTER PLAN

2010 Town Common Master Plan

- The City of Greenville Completed the Town Common Master Plan in 2010 to Capitalize on the Momentum of Uptown Development
- The Master Plan Offered a Holistic Overview of Revitalizing Town Common. The Master Plan Achieved the Following Goals Set by the City:
 - Maximize Full Potential of the Park
 - Address Park Deficiencies and Safety
 - Address the Needs and Desires of Citizens and Stakeholders

2010 Council Adopted Town Common Master Plan



2010 Council Adopted Town Common Master Plan



2010 Council Adopted Town Common Master Plan



FUTURE-RECOMMENDATIONS AND OPPORTUNITIES

PRINCIPLE H- SPUR PRIVATE ENTERPRISE

Proposed Strategies

Recommendations:

- Encourage/promote the idea of private entities supporting the redevelopment of the Town Common through carefully constructed agreements.
- Consider a multitude of potential enterprises that could play a role in the revitalization of the park, including:
 - · Cultural museum.
 - · Art galleries.
 - Cafes.
 - · Express service retail.
 - · Canoe/kayak/bicycle rental.
 - · Restaurants.
 - · Gift shops.
 - · Newsstands.
 - · Arts and crafts.
- Provide a multi-purpose civic building that includes flexible meeting space, kitchen/dining capabilities, outdoor patio, restrooms and an interpretive bell tower integrated into the structure.

Opportunity:

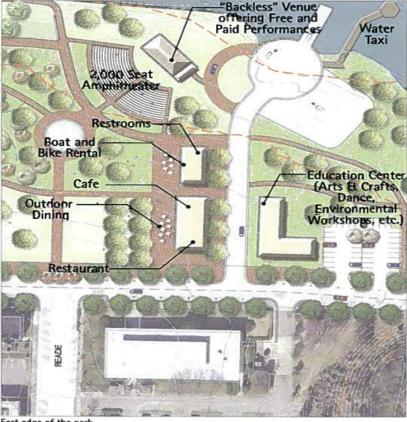
Use revenues generated by private enterprise to fund a park management corporation to maintain and manage the Town Common.







Southwest corner of the park



East edge of the park









City of Greenville 2010 Town Common Master Plan

• City Council Unanimously Adopted the Town Common Master Plan on November 8, 2010 (Bryant Kittrell, Marion Blackburn, Rose Glover, Max Joyner, Calvin Mercer, Kandie Smith)



Find yourself in good company®

TOWN COMMON EVENT CENTER & RESTAURANT PROJECT 2016 TOWN COMMON MASTER PLAN UPDATE

2016 Town Common Master Plan Update

- In 2016 City Council Contracted with Rhodeside and Harwell,
 Inc. for the Development of a Schematic Design and Master
 Plan Update for the Town Common
- The City Conducted an All Inclusive Engagement Process Involving Stakeholders and Citizens to Provide Input as to the Amenities and Design of the Park:
 - A Two Day Series of Meetings: August 29-30, 2016
 - Five Focus Group Sessions and One Public Open House
 - Initial Design Ideas and Alternatives Were Presented







2016 Council Adopted Town Common Master Plan Schematic Design



- Sycamore Hill Missionary Baptist Church Commemorative Tower + Plaza
- Sycamore Tree Grove + Commemorative Gardens
- 3. Relocated Veterans Memorial
- 4. Relocated Sundial

- 5. 1st Street Promenade
- Interactive Water Feature / Ice Skating Rink
- 7. Farmers Market Plaza
- Civic Building
- 9. Amphitheater + Event Lawn
- 10. Boardwalk

- 11. Multi-Purpose Field
- 12. Playground
- 13. Future Playground Expansion
- 14. Active Living Shoreline
- 15. Beach
- 16. Kayak Launch + Fishing Pier
- 17. Dock + Viewing Platform

- 18. Kayak + Canoe Rental
- 19. Town Creek Wetland Restoration Area
- 20. Parking + Access Drive
- 21. South Tar River Greenway
- 22. Restrooms
- 23. On-Street Parking
- 24. Planted Median

2016 Town Common Master Plan Update

• The City Council Voted Unanimously to Adopt the Town Common Schematic Design and Master Plan Update in November of 2016 (Kandie Smith, Rose Glover, McLean Godley, Rick Smiley, P.J. Connelly, Calvin Mercer)

Moving Forward With the 2016 Town Common Master Plan

The Following are a Few Amenities, (Represented in the 2016 Schematic Design) that the City has Completed Over Last 5 Years:

- Sycamore Hill Gateway Project (\$2M)
- Inclusive Playground (\$1M)
- Kayak Launch (\$50K)
- Fishing Pier (\$50K)
- Restrooms (\$400k)
- Parking Lot Resurfacing (\$150K)









Note: Approximately \$3.65 Million in Funding Since 2016 (Including \$750K Trillium Grant)

Moving Forward With the 2016 Town Common Master Plan

- The 2016 Master Plan Design Included an 11,000 Square Foot Event Center With a Café, Restrooms, Office Space, Storage Space and Expansive Views Out Into the Park (See Map)
- The Master Plan Design also Included:
 - Location for a Kayak/Canoe Rental Facility
 - Significant Improvements to a Town Common Amphitheater
- Per the Master Plan, the Event Space was to be Located Between Washington and Evans Street

2016 Council Adopted Town Common Master Plan Schematic Design



- Sycamore Hill Missionary Baptist Church Commemorative Tower + Plaza
- Sycamore Tree Grove + Commemorative Gardens
- 3. Relocated Veterans Memorial
- 4. Relocated Sundial

- 5. 1st Street Promenade
- Interactive Water Feature / Ice Skating Rink
- 7. Farmers Market Plaza
- Civic Building
- 9. Amphitheater + Event Lawn
- 10. Boardwalk

- 11. Multi-Purpose Field
- 12. Playground
- 13. Future Playground Expansion
- 14. Active Living Shoreline
- 15. Beach
- 16. Kayak Launch + Fishing Pier
- 17. Dock + Viewing Platform

- 18. Kayak + Canoe Rental
- 19. Town Creek Wetland Restoration Area
- 20. Parking + Access Drive
- 21. South Tar River Greenway
- 22. Restrooms
- 23. On-Street Parking
- 24. Planted Median

2016 Council Adopted Town Common Master Plan Schematic Design (Page 26)

A Place for Entertainment, Celebration, & Gathering...



A event lawn and amphitheater located in the western portion of the park will function as the park's major event space, while also accommodating a variety of other activities on a daily basis. The amphitheater is sized to accommodate crowds of 5,000 people and includes an area for a temporary stage and screen.

An 11,000 sq. ft. event center (civic building) will become a major civic anchor for the park and will include a large flexible meeting space, cafe, restrooms, office space, storage space, and expansive views out into the park.


- Amphitheater + Event Lawn
- Movable Stage
- Civic Building
- 4. 1st Street Promenade
- On-Street Parking (Including ADA Spaces)



Amphitheater



Civic Building





Find yourself in good company®

TOWN COMMON
EVENT CENTER & RESTAURANT PROJECT
PROJECT ENVISIONED BY THE CITY

Moving Forward With the 2016 Town Common Master Plan

- A Prospective Developer Would Privately Build & Operate an Event Center / Restaurant at the Town Common
- The Event Center / Restaurant Would be a Premier, First-Class Venue for:
 - Meetings
 - Convention Events
 - Weddings & Other Private Events
 - City Hosted Events
 - Indoor & Outdoor Dining with Views of the Park and the River

Moving Forward With the 2016 Town Common Master Plan

- As Included in the Master Plan, a Future Project Would Only Include an Event Center, Restaurant and Retail Space for Park Related Services
- As Included in the Master Plan, a Future Project <u>WOULD NOT</u> Include Any Other Type of Private Development Such as:
 - Housing of Any Type
 - Hotel
 - Office Space
 - Bar or Night Club
 - Any Type of Retail Activity Not Associated with the Park

Moving Forward With the 2016 Town Common Master Plan

- As Included in the Master Plan, Any Approved Project Would be Required to:
 - Be an Amenity of the Park that is an Integral Component of the Park
 - Complement the Character of Town Common
 - Fit in with Town Common
 - Serve all Patrons of the Town Common
- Local Examples of Event Spaces:
 - Rock Springs Center
 - The Martinsborough
 - 400 Saint Andrews

Moving Forward With the 2016 Town Common Master Plan

- City Council Would Have Final Approval of the Terms of Any Future Development of an Event Center / Restaurant
- The City WOULD NOT Sell Any Portion of Town Common to a Developer
- The City Would ONLY Lease the Land to a Prospective Developer Under a Long-Term Lease
 - Under a Long-Term Lease the City Would Maintain Control of the Property to Ensure the Facility is Operated as Required by the Development Agreement



Find yourself in good company®

TOWN COMMON EVENT CENTER & RESTAURANT PROJECT PROPOSED LOCATION

2016 Council Adopted Town Common Master Plan Schematic Design



- Sycamore Hill Missionary Baptist Church Commemorative Tower + Plaza
- Sycamore Tree Grove +
 Commemorative Gardens
- 3. Relocated Veterans Memorial
- 4. Relocated Sundial

- . 1st Street Promenade
- Interactive Water Feature / Ice Skating Rink
- 7. Farmers Market Plaza
- Civic Building
- 9. Amphitheater + Event Lawn
- 10. Boardwalk

- 11. Multi-Purpose Field
- 12. Playground
- 13. Future Playground Expansion
- 14. Active Living Shoreline
- 15. Beach
- 16. Kayak Launch + Fishing Pier
- 17. Dock + Viewing Platform

- 18. Kayak + Canoe Rental
- 19. Town Creek Wetland Restoration Area
- 20. Parking + Access Drive
- 21. South Tar River Greenway
- 22. Restrooms
- 23. On-Street Parking
- 24. Planted Median

Moving Forward With the 2016 Town Common Master Plan

- In 2018 the City Determined that the Event Space Could Not be Located Between Washington and Evans Street per Land and Water Conservation Fund (LWCF) Restrictions
- The City Received Approximately \$25,000 in LWCF Funding for the Construction of the Amphitheater in Mid 1980s
- Acceptance of the Funding Included the Requirement that the Vast Majority of the Park be Used for Outdoor, Open Space Activities
- The Commercial Location of the WOOW, Inc. Radio Tower was Identified as a Location that was Outside the LWCF Boundaries and Did Not Have Restrictions

Town Common Project Area




Town Common Project Area

- 1.4 Acre Parcel Located South of the Tar River,
 Adjacent to the Parking Lot and Boating Access
 (Area in Purple to the Right)
- Parcel was the Location of the WOOW, Inc. Radio
 Tower Used to Transmit the Station's Signal
- Property Was Not Purchased by City as Part of Shore Drive Urban Renewal Project
- The Parcel was Privately Owned Up Until 1988.
- The City Purchased the Property in 1988
- The City Leased the Property to WOOW, Inc. Until 2017
- In 2017 the City Removed the Radio Tower



Town Common Project Area Radio Tower Site Prior to 2017





Find yourself in good company®


TOWN COMMON

EVENT CENTER & RESTAURANT PROJECT

CITY COUNCIL GOALS & PRIORITIES

Council Goals and Priorities

- On March 8, 2018 City Council Unanimously Adopted it's City Council Goals and Priorities (Rose Glover, Kandie Smith, Will Bell, Rick Smiley, Will Litchfield, Brian Meyerhoeffer)
- One of the Strategic Priorities was to Continue to Implement the Town Common Master Plan:



Priority 6 Town Common Master Plan

Action Step 4:

Create and issue an RFP for a restaurant/event space to be developed in the 1.46 acres of Town Common that has no Land and Water Conservation Fund (LWCF) development restrictions.

Update:

- The East Group is creating an RFP for a public-private partnership related to the development of a restaurant/ event space on the eastern end of the Town Common.
- The RFP is nearing completion, and staff expects to issue the RFP by spring of 2019.
- Will be discussed more in-depth later today.

Council Goals and Priorities

- In 2018 the City Began
 Working With the East
 Group to Develop a
 Conceptual Design and
 Project Plan for a
 Prospective Project
- The Project was Presented to Council at the January, 2019 City Council Workshop



Precedent Used in Conceptual Design

Precedents:



Scioto Mile, Columbus, OH with Milestone 229 Restaurant http://www.sciotomile.com/parking/



Milestone 229 is a State of the Art, Glass Enclosed Restaurant in the Park that Provides Panoramic Views of the Riverfront and Fountain







Precedent Used in Conceptual Design

Precedents:



Shelby Farms Park, Memphis, TN with The Kitchen Bistro Festaurant



FedEx Event Center: 7,200 Square Feet Flexible Space with Lakeside Ballroom that Offers Expansive View of the Lake and the Park





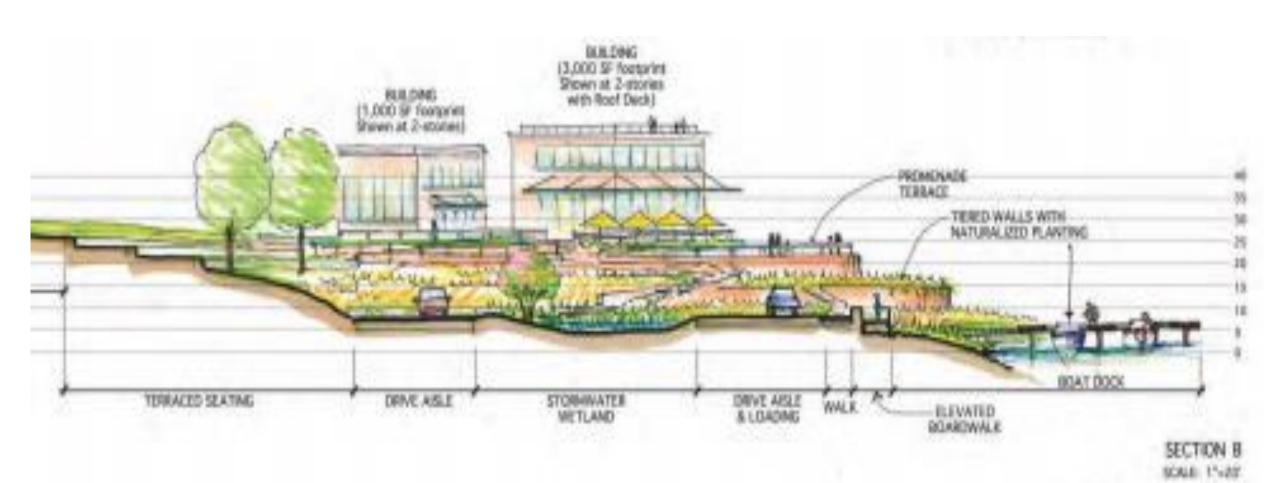


Conceptual Design



Conceptual Design





Council Goals and Priorities

- During Calendar Years 2019 2020, the East End of the Town Common was
 Used as the Lay Down Area for the Town Creek Culvert Project
- In March of 2021, the Public Began Dealing with the Impact of COVID-19
- Due to the Town Creek Culvert Project and COVID-19, the Town Common Event Center / Restaurant Project was put on Hold
- Now that that the Town Creek Culvert Project is Complete and the Community is Moving Past the Impact of COVID-19, the City has Begun to Move Forward with Planning for a Prospective Project

Council Goals and Priorities

- In Order to be in a Position to Allow for a Future Event Center / Restaurant
 Project, the Eastern Portion of the Town Common Has Been Requested to be
 Rezoned from Office Residential (High Density) and Residential (High Density
 Multi-Family) to Downtown Commercial
- This Designation Would Allow for an Event Center / Restaurant to be Located on that 1.4 Acre Parcel



Find yourself in good company®

TOWN COMMON EVENT CENTER & RESTAURANT PROJECT SUMMARY

Moving Forward the 2016 Council Adopted Town Common Master Plan!

A Place for Entertainment, Celebration, & Gathering...



A event lawn and amphitheater located in the western portion of the park will function as the park's major event space, while also accommodating a variety of other activities on a daily basis. The amphitheater is sized to accommodate crowds of 5,000 people and includes an area for a temporary stage and screen.

An 11,000 sq. ft. event center (civic building) will become a major civic anchor for the park and will include a large flexible meeting space, cafe, restrooms, office space, storage space, and expansive views out into the park.


- Amphitheater + Event Lawn
- Movable Stage
- Civic Building
- 4. 1st Street Promenade
- On-Street Parking (Including ADA Spaces)



Amphitheater



Civic Building



Summary

- Any Project Brought Forward by a Developer for Council Consideration Would have to be Centered Around Terms Acceptable and Agreeable to the Council
- Any Project Located on the Property Would have to Complement the Town Common, Fit in with Town Common and Serve all Patrons of the Town Common
- A Project Would Only Move Forward Under a Long-Term Lease Between the Developer and the City. No City Property will be Sold
- A Developer Proposed Project Would be Presented to the Public at a Public Meeting(s). Comments From the Meeting(s) Would be Shared With Council Prior to Moving Forward With a Project

